

**Flood Protection Expert Group** 

# Assessment of Flood Monitoring And Forecasting in the Danube river basin



# 1. In General about the Danube River Basin

International cooperation of Danube countries has a long tradition especially as far as the utilization of the Danube River as a natural water-way for navigation and transport is concerned. An intensive economic and social development of Danube countries necessitates optimum water utilization not only in the Danube itself but also in its tributaries – i.e. within the whole drainage basin – for drinking and process water supply, hydropower and navigation purposes. The need to protect population and property from disastrous floods led to an effective cooperation of Danube countries.

The Danube with a total length of 2 857 km and a longterm daily mean discharge of 6 500 m<sup>3</sup>.s<sup>-1</sup> is listed immediately after the River Volga (length 3 740 km, daily mean discharge 8 500 m<sup>3</sup>.s<sup>-1</sup>) as the second largest river in Europe. In terms of length it is listed as  $21^{st}$  biggest river in the world, in terms of drainage area it ranks as  $25^{th}$  with the drainage area of **817 000 km<sup>2</sup>**.

The Danube River Basin (DRB) extends in a westerly direction from the Black Sea into central and southern Europe. The limits of the basin are outlined by line of longitude 8° 09' at the source of the Breg and Brigach streams in Schwarzwald Masiff to the 29° 45' line of longitude in the Danube delta at the Black Sea.

The extreme southern point of the Danube basin is located on the 42° 05′ line of latitude within the source of the Iskar in the Rila Mountains, the extreme northern point being the source of the River Morava on the 50° 15′ line of latitude. Eighteen countries shared the Danube catchment: significant countries - Germany, Austria, Czech Republic, Slovakia, Hungary, Slovenia, Croatia, Serbia, Bosnia and Hercegovina, Romania, Bulgaria, Moldova, Ukraine – the smallest, almost insignificant parts of the catchement area are in Switzerland, Albania, Italy, Poland, and Montenegro. The source of the Danube tributaries adjoin the source of the Rhine tributaries in the west and northwest; The Weser, Labe, Odra and Visla river basin in the north, the Dnester river basin in the northeast and basins of the rivers flowing into the Adriatic and Aegean Sea in the south.

The River Danube drainage basin includes glacier-covered mountains, mid-mountain chainsclad with forests, karst formations devoid of growth, highlands and uplands, table lands plateaus with deeply cavered river valleys, and wide plains and depression parts.

About one-third of Danube River basin is mountainous, while the remaining two thirds consist of hill and plains. The mean altitude of the river basin is only 475 m, but the maximum difference in height between the lowland and alpine Peaks is over 3,000 m.

The Danube River basin is devided into four parts: the Upper region, the Middle region the Lower region and the Danube delta.

**The Upper Region** extends from the source tributaries to the Gate of Devin at the confluence with Morava. After the confluence of the river Brigach and Breg, the river is called the Danube (*Donau* in German). Downstream from this point the river follows the fault gap through the german Alp and its well-shaped valley. Major tributaries from the south, including the river Iller, Lech, Isar, Inn, Salzach, Traun, Enns and Ybbs drain the alpine sub-basins and augment the discharge in the Danube substantially. For example, the river Inn has a larger mean annual discharge then the Danube itself at the confluence. Orginally, these mountain tributaries transported large amounts of sediments, but sediment load is now greatly reduced because of the construction of hydraulic works. Major tributaries from the north are the rivers Naab, Kamp and Morava/March. The Morava is the most important and drains the Czech part of the Danube river basin and smaller areas of Slovakia and Austria.

**The Middle Region** is the largest of three regions, extending from confluence with the River Morava at Bratislava to the gorge of the Danube at the Iron Gate dam. Here the Danube enters a flatland region. The sediment-carrying capacity of the river is reduced and gravel and coarse material have been deposited. At times the river separates into branches forming several islands. The major tributaries in the region are from the left; the rivers Váh, Hron, Ipel' and Tisza and from the right, the river Leitha, Raab, Drava, Sava and Velika Morava. Down to the confluence with the river Drava the mean runoff rate has increased to about 5,700 m3/s. At Velika Morava, the 117 km long gorge section begins between the Carpatian and Stara Planina (the Balkan Mountains). This gorge has been filled by large reservoirs for hydropower and navigation.

**The Lower Region** is formed by Romanian – Bulgarian lowland and its surrouding upland plateaus and mountains. From the mouth of River Timok to Silistra, the Danube forms the Romanian-Bulgarian border, flowing mostly east. The Danube flows as a wide (800 m), slow-moving River, with extensive, well developed alluvial plains especially on the left bank. The inundated area during floods can reach a width up to 10 km. The right bank is a narrow riverine plain flanked by steep bank. Much of the sediment load of the Danube is deposited behind the Iron Gate Dams, resulting in active riverbank erosion in this floodplain.

**The Danube Delta** covers an area of about 600,000 ha. It was created by the division of the river into tree main branches, forming a triangle with about 70 km long sides. Almost two-thirds of the delta area is seasonally submerged due to the low absolute altitude. The whole of Romanian part of the delta was declared a Biosphere Reserve in 1990 and registred under the Ramsar Convention. Over half of its areas is listed under the World Heritage Convention. Some 15,000 ha of the Ukrainian part of the Deltais protected the rest being used for agriculture. The population in the Romanian part of the delta is only 15 000, while the Ukrainian part has about 68 000 inhabitants.

2800 2750 2700 2650 2600 2550 2500 2450 2450 2450 2400 2350 2300 2300 2550 2000 2150 2000 2000 1950 1900 1850 1800 1750 1600 1650 1600 1650 1600 1650 1600 1650	228 222 222 211	.,7		2	2783					278	3 6,5 6,9						2 3 4 5 6 7 8 9	2281,7 2256,9 2225,2 2200,7 2135,2 2111,8 2015,2	Regensburg- Schwabelweis Isar Hofikirchen Inn Engelhartszell Wehrstelle-Ascha Linz Enns Kienstock Stein-Krems Korneuburg-Wiei
2750 2700 2650 2600 2550 2500 2450 2450 2400 2350 2300 2300 2250 2000 2150 2000 1950 1900 1900 1850 1700 1650 1600 1550 1500	228	.,7								237	\$.5 \$.9						4 5 7 8	2256,9 2225,2 2200,7 2135,2 2111,8 2015,2	Isar Hofkirchen Inn Engelhartszell Wehrstelle-Aschi Linz Enns Kienstock Stein-Krems
2700 2650 2600 2550 2500 2450 2400 2350 2300 2350 2000 2150 2000 2050 2000 1950 1900 1950 1800 1750 1600 1550 1500 1550	228	.,7			256,5	) 				225	Q.						4 5 7 8	2256,9 2225,2 2200,7 2135,2 2111,8 2015,2	Hofkirchen Inn Engelhartszell Wehrstelle-Asch Linz Enns Kienstock Stein-Krems
2650           2600           2550           2500           2450           2400           2350           2300           2250           2000           2150           2000           2150           2000           1950           1900           1850           1700           1650           150           150           150           1600	228	.,7			256,5	)				225	Q.						5 6 7 8	2225,2 2200,7 2135,2 2111,8 2015,2	Inn Engelhartszell Wehrstelle-Asch Linz Enns Kienstock Stein-Krems
2600 2550 2500 2450 2400 2350 2300 2250 2000 2150 2000 2050 2000 1950 1900 1850 1800 1700 1650 1600 1550	228	.,7			256,5	)				225	Q.						6 7 8	2200,7 2135,2 2111,8 2015,2	Engelhartszell Wehrstelle-Asch Linz Enns Kienstock Stein-Krems
2550 2500 2450 2400 2350 2300 2250 2000 2150 2000 2050 2000 1950 1900 1850 1800 1750 1600 1550 1500	228	.,7			256,5	)				225	Q.						7	2135,2 2111,8 2015,2	Wehrstelle-Asch Linz Enns Kienstock Stein-Krems
2500 2450 2400 2350 2300 2250 2000 2150 2000 2050 2000 1950 1900 1850 1800 1750 1700 1650 1600 1550	228	.,7			256,5	)				225	Q.						8	2111,8 2015,2	Linz Enns Kienstock Stein-Krems
2450 2400 2350 2300 2250 2000 2150 2000 2050 2000 1950 1900 1850 1800 1750 1600 1550 1500	228	.,7			256,5	)				225	Q.					F	8	2111,8 2015,2	Enns Kienstock Stein-Krems
2400 2350 2300 2250 2000 2150 2000 2050 2000 1950 1900 1850 1800 1750 1700 1650 1600 1550	222	5,2			256,5	)				225	Q.							2015,2	Kienstock Stein-Krems
2350 2300 2250 2200 2150 2000 1950 1900 1850 1850 1750 1600 1550 1500	222	5,2		2	256,5	)				225	Q.						9		Stein-Krems
2300 2250 2200 2150 2000 2050 2000 1950 1900 1850 1850 1700 1650 1600 1550 1500	222	5,2			256,5	, 								-	-			1020.1	
2250 2200 2150 2100 2050 2000 1950 1900 1850 1800 1750 1700 1650 1600 1550	222	5,2								220								1020.1	Korneuburg-Wie
2200 2150 2000 2050 2000 1950 1900 1850 1800 1750 1700 1650 1600 1550 1500	222	5,2						Ì		220				-	-	-	10		
2200 2150 2000 2050 2000 1950 1900 1850 1800 1750 1700 1650 1600 1550	211							Η	_	220		1		-	_		11		Morava
2150 2100 2050 2000 1950 1900 1850 1800 1750 1700 1650 1600 1550		1.8								-	17	-		$\rightarrow$	_		12		Bratislava-Devir
2100 2050 2000 1950 1900 1850 1800 1750 1700 1650 1600 1550		1,8								213	12						13		Rába
2050 2000 1950 1900 1850 1800 1750 1700 1650 1600 1550 1500	1794			21 10 21 10				Н	1		-	L		_	_		14	1791,3	
2000 1950 1900 1850 1800 1750 1700 1650 1600 1550 1500	1794			2		1		Ц						_	_		15	1768,3	Komárom
1950 1900 1850 1800 1750 1750 1650 1600 1550 1500	1794			20	. 1			Ц		201	5,2				-		16		Vah
1900 1850 1800 1750 1700 1650 1600 1550 1500	179-										2 22					0.00	17		Hron
1850 1800 1750 1700 1650 1600 1550 1500	1794		1	2 - 33						192	-				1		18		Ipoly
1800 1750 1700 1650 1600 1550 1550	1794			1	879.8	1				187	9,8				188	.3	19		Nagymaros
1750 1700 1650 1600 1550 1550	1794			-							1.3				10		20		Budapest
1700 1650 1600 1550 1550		1		8 8				Н		179	.3				176	5.8	21	1560,6	Dunaföldvár
1650	-			- 1	768,3	F	-	Н		176	3	+		-+	171	6	22	1446,9	Mohács
1600				24		-	-	Н		169	1.0			-	170	22	23	1425,5	Bezdan
1550 -	-			-	040.	+	-	Н		164	5				170		24	1382,5	Drava
	+						-	Н		156		-		-	-		25	1367,3	Bogojevo
		2.23	10.10	3 33			-	Н	-	144		-		-	-		26	1336,5	Vukovar
	-		-				-	Н	_	_	-			-	-		27	1301,5	llok
				_				Н		142		-		-			28	1255,1	Novi Sad
1400	1382			3 - 22				Н	-2	136	7,3	-		-	-		29	1214,5	Tisza
1350		0.000	10.00	20 22				Ц		133	5	L		_			30	1174,0	Zemun
1300	136							Ц		130	5						31	1170,0	Sava
1250		S		1	255	871			<u> 11</u>	125	1						32	1116,3	Smederevo
1200		1	-								· .				121	4,5	33	1104,5	V. Morava
1150	1170									117							34	1016,2	Drencova
	1104	5					1		-3	1110	6,3						35	954,0	Orșova
1100	1.00	-		3 - 92					18 -		1 3				- 8		36	931,0	Drobeta.
1050								Н		101	6,2								Turnu Severin
1000				-		-		Н	1	954							37	845,7	Timok
950		2.12		-		-		Н	8	931							38	\$33,6	Novo Selo
900		5.52		2. 32				Н				<u> </u>					39	795,0	Calafat
850	845,	/		21 - 22 	833.0		-	Н	-								40	743,3	Lom
800	-			-		-	-	Н		795	-	-			-		41	691,6	Jiu
750	+	2.2			743,3	-		Н	22	+	1						42	678,0	Oriahovo
700	-				670	-		H	22	-	-	-			691	5	43	637,0	Isker
650	-	2.23		3 23	678			$\vdash$	-		-	-			-		44		Corabia
600	637		1	-		_	-	Η		630		-			600	6	45	600,6	Olt
550					\$54.3			Н		-		-		4			46	554,3	Svistov
500	536,			3 - 3	105				12	-							47	536,7	Jautra
450										493							48		Roussé
400										430					432		49		Giurgiu
10 Con 10 C				100	375,5				1						18-		50	432,0	Argeş
350		1			300				-9								51	430.0	Oltenita
300					253			Н									52	375,5	Silistra
250	1	1						Н	-3		2.18				231	1	53	300,0	Cernavodă
200	155	1		3 39				Н	22	170							54	253,0	Hârsova
150	1					-		Η			1			-	134	1	55	231,1	Ialomița
100			+	-	71,3	-		Н	-	+	-	-		+			56	170,0	Brăila
50		2 - 2 - 2 2 - 2 - 2	+ +	2 2		0		Н		-	2.0	-	$\vdash$				57	155,1	Siret
0	-					- 14	·	Ч		+	1	-	-		-		58	134,1	Prut
500	4	0 3	00	200	10	0	0		1	00	2	00	30	0	400	500	59	71,3	Tulcea
-	1	1.0	a. 1 0	00	1	2				D1.	-1-	¢-	0 1		0x k	m <sup>2</sup>	60	0,1	Sulina

Increase area of the Danube River basin

## 2. Climate and Hydrological Conditions of the Danube River Basin

Climatic conditions of the DRB are influenced by its position in the moderate climatic zone of the Northern Hemisphere, with regular alternating of the seasons of the year. Due to the elongated shape of the DRB in the west–east direction the climatic conditions are variable. In the main contributing areas the complicated orographic structure of the Alpine and Carpathian regions has the most significant impact on climatic variables. Differences extend from the Upper Danube with high Atlantic influence to the eastern territories affected by continental climate. South of the Alps and in the middle Danube Basin, especially in the Drava and Sava basins, the climate is influenced by the Mediterranean. Interaction of the mentioned three main effects can trigger floods in the Carpathian basin in any period of the year.

The range of fluctuation of mean monthly air temperatures between the warmest and coldest months increases from the upper Danube basin with 20-21 °C to the confined Carpathian basin with 22-24 °C and to the lower Danube reaches with 26 °C. Average annual air temperature within the basin ranges from -6.2 to 12 °C. The lowest value originates from the Alpine summits, the highest mean annual temperature was observed at the Black Sea coast. In the entire DRB July is the warmest month, January being the coldest one. Winter usually lasts from December to February. The summer is usually hot and lasts from about June to August. The absolute range of recorded temperatures is from -41 °C to 45 °C.

The hydrological regime, especially the runoff conditions of the Danube, is substantially influenced by precipitation. Average annual precipitation fluctuates within the range of above 3000 mm in high mountains to 400 mm in the delta region. In upper Danube regions precipitation fluctuates between more than 2000 mm in the upland areas of the Alps and up to 600 - 700 mm in mid-altitude. However, the actual figures can deviate drastically from the long-term mean values. There has been recorded daily precipitation of more than 260 mm at the upper Danube.

The catchments of central Danube regions are characterised by similar range. Annual precipitation varies from just above 500 mm in the middle Tisza region to above 2000 mm in the high mountains. Contributing areas of the Upper Drava and Sava in the Julien Alps and in the Kupa spring region have the highest value up to 3800 mm.

In the plains of the lower Danube the precipitation is only 500-600 mm, though the lowest annual values are below 400 mm.

The number of days with snow cover, the duration and depth of snow increase with the altitude. The Alpine regions have an average such days less than 60 while at elevations above 3000 m more than 190.

The shortest duration of snow cover (~10 days) is at the Black sea coast. The snow cover last for only 20-30 days in the Hungarian Plains, 40-60 days in the upper Danube basin, the mean proportion in the total annual precipitation being 10% - 15%. In the Alpine foothills and in high regions of mid-mountains the snow cover lasts

more than 100 days (20% to 30 % of precipitation falls in the form of snow). The snow cover remains more than four months in the highest regions of the Alps (above 1500 m a.m.sl.). The snow cover survives relatively longer also in the Carpathians, more than year just above 2000 m.

The upper Danube has a regime characterized by two distinct seasons: high-water season, and low-water season. All the way to mouth of the Morava/March the Danube River belongs to the glacial type, with maximum monthly discharge in July and minimum in winter months (January-February). Discharges down to the Tisza mouth are still under dominant influence of the glacial regime. However, further downstream the River Danube discharge regime is changing, especially downstream from larger tributaries, such as Tisa and Sava Rivers. Thus, the histogram of monthly discharges on the lower Danube is similar to ones on lower Sava and Drina Rivers, with two maximums during the year. Low discharges on the Danube River appear during early autumn (September-October).

Flood protection activities are mostly related to plain floods; however flash floods and torrential floods of small streams have even higher damage potential. Valleys of the Central Alps, the peripheral mountains, Carpathians and Dinarians belong to regions with such type of risks, combined even with debris and mud flows. Due to climatic and morphologic conditions ice jam floods may also occur along the Danube and her tributaries in the Carpathian basin.

In general, the floods which occur in the Danube river basin, can be divided into several main types as follows:

- *Winter and spring floods* caused by snow melting which can be combined with rain. This type of flood is most frequent in under-mountain areas but these floods can also affect lower reaches of the rivers.
- *Summer floods* caused by long-lasting regional precipitation. These floods usually occur on all watercourses in the area exposed to the precipitation with highest impacts along middle or large-size rivers.
- Summer floods caused by short high-intensity storms (frequently over 100 mm during several hours) affecting relatively small areas. These floods can occur anywhere on small rivers with catastrophic consequences mainly in those basins that are highly declined and fan-shaped.
- Winter floods caused by ice phenomena, which can occur also during the periods when the flows are relatively low. These floods occur in those river reaches which are exposed to formation of ice jams, etc.

Hydrological conditions on the territory of the country are predominantly the causing factors of the floods.

# 3. Flood monitoring system

#### 3.1. Description of the meterological network

The meteorological monitoring network consists of synoptic and additional synoptic stations, where the automatic meteorological station are established; network of climatological stations and network of rain gauge stations (modus WMO). Generally, the observation system in the Danube river basin consists of station measurement and remote sensing tools, such as radar, satellites and lightning detection systems. For hydrological purposes, the raingauge stations and weather radars play an important role. The number of raingauge stations in the Danube river basin is about 3 500. Most of them are manually operated and have a status of so-called cooperative stations, i. e. the observers are not professional meteorologists.

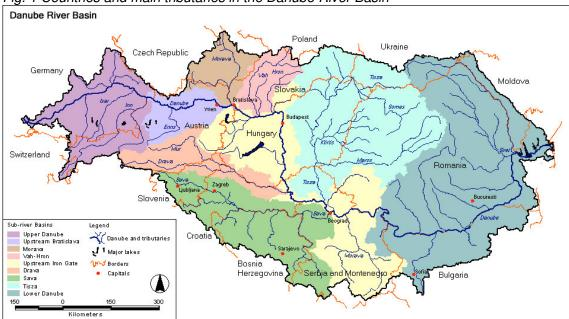


Fig. 1 Countries and main tributaries in the Danube River Basin

State	Radar network	Raingauge stations	Raingauge telemetric stations	Climatological stations	Precipitation forecast
Austria	4	259	61		INCA ALADIN-Vienna, ECMWF
Bosna and Herzegovina	-	15	16	15	HRM WRF-NMM WRF-ARW
Bulgaria	1	500	35		ALADIN
Croatia	8	337	61	154	ALADIN-HR, ALADIN- SLO, MRF
Czech Republic	2	240	60	60	ALADIN ECWMF
Germany	16	400			LME (Local Model Europe GME Global Model Europe ECWMF
Hungary	3	1200	173	148	ALADIN, ECMWF, QPF, DWD, COSMOLEPS
Moldova	2	25	-	7	ECMWF Offenbah Brackchell GFS Using Internet
Romania	9	281		160 (87 with automatic weather stations)	ALADIN LM MM5
Serbia and Montenegro	13	710		28	ECWMF ETA, GME
Slovak Republic	2	227	24	39	ALADIN, ECMWF, INCA
Slovenia	1	127		39 (24 automatic)	ALADIN/SI, ECMWF, INCA,DWD

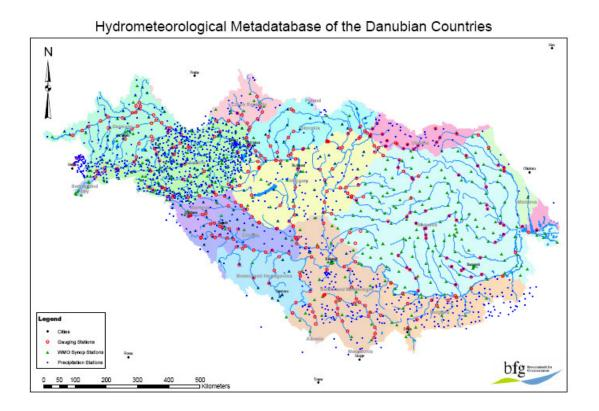


Fig. 2 Hydrometeorological metadabase of the Danube Countries

Precipitation gauge stations network and the meteorological stations are basic supply for the real-time hydrological forecasting. It is essential to have an instant precipitation estimate which is being achieved by the raingauge telemetric network of approximately 1 000 stations located in the Danube River Basin.

# 3.2. Desription of the hydrological monitoring network

The network of main watergauge stations in DRB countries is listed in the Table 3 More information on these stations is available on the national web-sites (see Table 2).

State	Numer of gauge station	Data transmission	link
Austria	146	52	www.noel.gv.at
			www.ooe.gv.at
Bosna a Herzegovina	15	50	www.voda.ba
Bulgaria	215	6	www.meteo.bg
Croatia	331	113	www.voda.hr
Czech Republic	145	80	www.chmi.cz,
			www.pmo.cz
Germany	600	560	www.elwis.de
			www.hnd.bayern.de

Table 2 Hydrological observation

Hungary	542	180	www.hydroinfo.hu
			www.vizugy.hu
			www.ovisz.hu
Moldova	16		www.meteo.md
Romania	903		www.hidro.ro
Serbia and	195	15	www.hidmet.gov.rs
Montenegro			
Slovak Republic	371	190	www.povodia.sk/dunaj/de/
			www.shmu.sk
Slovenia	147	34	www.arso.gov.si

Table 3 Main water gauge stations on Danube

Station	River	Country Code	Distance from the mouth (river km)	Area (km²)	Gauge zero point above sea level (m)	Start of Obs.	End of Obs.
Hundersingen	Danube	DE	2662,40	2629	542,84	1930	
Berg	Danube	DE	2613,00	4037	489,58	1930	
Neu-Ulm, Bad Held	Danube	DE	2586,70	7578	464,92	1931	
Dillingen	Danube	DE	2538,30	11315	415,00	1924	
Donauwörth	Danube	DE	2508,10	15037	394,78	1924	
Ingolstadt	Danube	DE	2458,30	20001	360,40	1924	
Kelheim	Danube	DE	2414,80	22950	337,10	1924	
Oberndorf	Danube	DE	2397,38	26446	331,15	1926	
Schwabelweis	Danube	DE	2376,49	35399	324,49	1924	
Pflelling	Danube	DE	2305,53	37687	308,16	1926	
Hofkirchen	Danube	DE	2256,86	47496	299,60	1901	
Achleiten	Danube	DE	2223,10	76653	287,70	1901	
Wehrstelle KW Aschach	Danube	AT	2162,67	78190	260,00	1976	
Kienstock	Danube	AT	2015,21	95970	194,00	1976	
Hainburg an der Donau	Danube	AT	1883,92	104178	135,25	1961	
Devín Bratislava	Danube	SK	1879,80	131244	132,87	1990	
Rajka	Danube	HU	1848,40	131475	122,58	1955	
Dunaremete	Danube	HU	1825,50	131543	113,24	1953	
Medvedov	Danube	SK	1806,30	132168	107,42	1979	
Komárno	Danube	SK	1767,10	171623	103,4	1931	1995
Dunaalmás	Danube	HU	1751,80	171721	103,12	1948	
Nagymaros	Danube	HU	1694,60	183534	99,43	1883	
Budapest	Danube	HU	1646,50	184893	94,97	1924	
Dunaújváros	Danube	HU	1580,60	188273	90,30	1945	
Dombori	Danube	HU	1506,80	189538	83,52	1936	
Baja	Danube	HU	1478,70	208282	80,99	1930	
Mohács	Danube	HU	1446,90	209064	79,20	1924	
BATINA	DANUBE	HR	1424,84	210250	80,45	2001	
ALJMAŠ	DANUBE	HR	1381,50	251573	78,08	1909	
VUKOVAR	DANUBE	HR	1336,50	253147	76,19	1856	
ILOK	DANUBE	HR	1301,50	253737	73,97	1856	

BAZIAS	Danube	RO	1072,50	570896	64,17	1878	
Novo Selo	Danube	BG	833,60	584900	27,00	1937	
Lom	Danube	BG	743,30	588860	22,89	1921	
Svishtov	Danube	BG	554,30	650340	15,10	1917	
ZIMNICEA	Danube	RO	553,50	658400	16,22	1879	
Rousse	Danube	BG	495,60	669900	11,99	1908	
Silistra	Danube	BG	375,50	689700	6,50	1941	
VADU OII	Danube	RO	237,80	709100	2,63	1954	
ISACCEA	Danube	RO	103,70	805700	0,63	1895	

#### 3.3. Inventory of the international monitoring network as defined by bilateral and multilateral agreements

The bi-lateral agreements on co-operation on transboundary waters related to flood protection are shown in the Table 4

AL	AT	BA	BG	CH	CS	CZ	DE	HR	HU	IT	MD	MK	PL	RO	SI	SK	UA
					Х												
				(x)		х	х		х	(x)					х	х	
								х									
					Х							х		Х			
	(x)																
Х			Х						х					Х			
	х						х						х			х	
	х					х			х								
		Х							х						х		
	х				Х			х						Х	х	х	Х
	(x)																
														Х			Х
			х														
						х										х	Х
			х		Х				х		х						Х
	х							х	х								
	х					х			х				х				Х
									х		х		х	х		х	
		(x) (x) (x) (x) (x) (x) (x) (x)	(x)       (x)       x       x       x       x       (x)       x	Image: Constraint of the second se	Image: state of the state o	Image: system of the system	x     x       x     x	Image: system of the system	Image: state of the state	Image: Second system of the	Image: state of the state	Image: state of the state	Image: state of the state	Image: state of the state	Image: state of the state	Image: Second system of the	Image: Section of the section of t

Table 1

X - formal agreement between states, (x) = bilateral cooperation without formal agreement

# 4. Development of the flood information service for the Danube river basin

#### 4.1. The flood information service

Activities associated with protection against floods are governed by the respective legislation of each Danube state (the Water act, the Act on Crisis Management, the Act on Integrated Rescue System etc.). All basic and foreseeable measures for protection against floods should be specified in the flood protection (contingency) plans. All measures are governed by the Flood protection authorities and in case of large disastrous floods also by Crisis authorities. Flood protection authorities and Crisis authorities are bodies of the State and/or municipal administration fully responsible in pertinent areas for organisation of the flood protection services. These authorities' co-ordinate and control the activities of other participants involved in the flood protection.

The extent of the flood risk determines the order of the flood prevention activities (differ for selection countries):

- I. STATE OF ALERT
- II. STATE OF DANGER
- III. STATE OF EMERGENCY
- IV. SEVERE SITUATION

The individual states depend on the waterlevels or discharges, which are defined for every section of the river according to the flood plans. The state of alert generally occurs when the water level rises above the river channel. The states of danger, state of emergency and severe situation are proclaimed at the behest of the competent river basin authority with reference to the hydrological forecast.

The major tasks of the **meteorological services** of the Danube states in the area of flood forecasting include monitoring and forecasting of the weather situation, and advisory and warnings on dangerous weather events such as heavy precipitation, storms, hail etc. Quantitative precipitation forecast belongs to the most important activities of the meteorlogical services and it is provided through the use of numerical weather modelling by the top European Meteorological Services (France, Germany, UK). This information is supplemented by data from the meteorological satellites and maps of rain intensities provided by national meteorological radars.

The **hydrological services** monitor the current situation on the rivers in the Danube river basin by gauging stations which provide regular hydrological information that is supplemented with the data from the River Basin Authorities. Hydrological data include those on flow regulation in reservoirs which influence the flood transit.

Forecasting methodology was improved by developing and introducing **hydrological models** into the forecasting service. The hydrological forecasting system is connected to the meteorological forecasting system. Rainfall-runoff and routing models are calibrated for all main river basins and river reaches in the DRB. Data on observed precipitation and quantitative precipitation forecast (QPF) enter to the models and this allows to extent the lead time up to **48** hours. In winter period the snow melting model is used within the system.

The **flood forecasting service** regularly provides hydrological forecasts to the River Basin Authorities and other stakeholders and publishes them on a web-site. In case of flood it informs the flood protection authorities and other participants involved in the flood protection about flood danger and flood evolution. Warning messages are disseminated as soon as the extreme meteorological or hydrological conditions have been forecasted, and during floods they are accompanied by information on the flood evolution and its further prediction.

## 4.2. Input of precipitation forecast

Meteorological data and weather forecasts are the most important components of a flood forecasting and early warning system.

#### Data sources – domestic and those from international cooperation

#### Satellite

Data from Meteosat Second Generation (MSG-1) is received by EUMETCAST DVB system.

#### • Radar

Automatic production of typical radar data (base reflectivity, rain intensity, VIL, CAPPI, PPI, etc.) Every Danube state can also use data from neighbouring countries through the CERAD network.

- Terrestrial stations
  - Meteorological stations
  - Automatic rainguage stations Online data
  - Climatological stations

#### Nowcasting and very short range forecasting system (0-6 h forecast)

Warnings of severe weather phenomena are provided at the forecasting offices through the use of information obtained from radar, satellites and numerical models that are interpreted subjectively. There are available tools for monitoring and tracking weather systems and diagnostic tools, which are part of the radar software.

#### Short-range forecasting system (6-72h forecasts)

Short-range forecast is based in most of the Danube countries on the high resolution LAM ALADIN model. It is a limited area numerical meteorological model (LAM) designed for operational use. The ALADIN model was developed in 1991 by cooperation of Meteo France with European countries. It is still being refined according to a scientific plan in order to improve quality of its forecasts. Two new version of model are issued twice a year (in average).

#### Mid-range forecasting system (72-240h forecasts)

The mid-range forecast covers ranges from 3 days (72 h) up to 10 days. There is great uncertainty in predictions for such long ranges, due to the chaotic nature of the atmosphere. Therefore, 18 ensemble forecast methods (EPS) are used to address the uncertainty of weather developments. In practice, the prediction of an event (a given amount of precipitation, for example) is associated with its probability of occurrence. These kinds of forecasts are usually generated with low resolutions and are therefore useful only for the prediction of the probability of regional floods or of the occurrence of early spring floods.

A recommendable solution for European flood forecasting services is membership in **ECMWF**, which provides the highest quality mid-range forecast from the most

scientifically developed operational suite (deterministic and ensemble as well) in the world.

# 4.3. Hydrological Forecasting and Products

## Forecasting Methods:

For the Danube – the basis of the forecasting methods is a **simple method** of corresponding water stages/discharges, which can be seen as more traditional but is very reliable.

## Hydrodynamic models

For modelling of the flood wave run at the upper part of Danube (Germany, Austria) the hydrodynamic model is used. The discharge at the main tributaries of the Danube is calculated by separate rainfall runoff models based on computation of direct runoff and its transformation to river runoff. Also, the raifall-runoff relation to the API (antecedent precipitation index) with numerical and gaphic expression is used.

## Rainfall-runoff model

Discharge forecasts for the tributaries on the basis of precipitation - discharge - models (N-A-models) are attached to the hydrodynamic models.

N-A models are deterministic models. They calculate discharges as a reaction of precipitation. In the simplest case a discharge-effective area of precipitation is accepted as a proportional part of the total precipitation in dependence of the wetness of the area and overlaid by superposition over a firm linear relationship (unit hydrograph curve) between precipitation and discharge reaction. In case of the river basin model, the hourly precipitation data, the discharge data, the precipitation forecasts, and snowmelt - computations and precipitation predictions are introduced into the model. QPF plays a dominant role among the forecast results for river basins of size up to 10 000 km<sup>2</sup>. An improvement of the forecast, the interaction with end-users and new tools and techniques are the key areas of future development.

### Uncertainty

- Uncertainty in hydrological forecast due to QPF uncertainty
  - QPF uncertainty is the most important uncertainty source. Unfortunately it remains unexpressed. The use of EPS ensembles from ECMWF is not a proper approach for small streams and mountainous areas. Therefore either the use of meteorological ensembles based on fine resolution NWP or the statistical postprocessing of QPF have to be considered as an alternative. In both cases a close cooperation with meteorologists (developers and forecasters) is necessary.

#### - Uncertainty due to other sources

The other types of uncertainty have to be taken into account as well: the uncertainty of model parameters calibration ot that of initial conditions etc. There are some tools currently available for decrease of those uncertainties (e.g., temporal parameters change, initial conditions optimalization)but statistically based expression seems to be a more promising tool for future.

- Uncertainty combination to produce probabilistic hydrological forecast After expressing of QPF and other sources uncertainty the total uncertainty has to be derived by combination of uncertainties.

#### Tools and techniques

- More use of radar data
  - Very good experience with assimilation of radar data leads us to extend its use in flood forecasting. This version will be "more distributed" in the meaning of computing smaller internal catchments (with not observed closing water gauge) for every catchment the MAP radar estimate will input.
- Nowcasting & flash flood forecasting

Flash flood forecasting is a very problematic task as regards both warning and accurate localization of possibly endangered area. That is the field of important cooperation between meteorologists and hydrologists. The aim is to develop some reasonable and operationally usable tool for production of grid risk maps of dangerous precipitation amounts in the first step. This tool should be combined with radar data in the step two.

- Distributed models

Some studies and projects prove the growing possibilities of operational use of distributed (grid based) hydrological models in near future. If a new operational system will be developed it should be the distributed one. With two or more operational systems ("old" lumped man operated, one automatic distributed) the multi-model approach appears to be very beneficial to "express" the uncertainty.

- Data measuring and transmission

To ensure a proper function of automatic gauges a continuous improvement of measuring technology and "not limited" maintenance is necessary (resulting in great budget demands). The transferring technology has to follow the telecommunication development – it is necessary to find a cheap and robust transfer technology. Ideally two independent ways of data transfer from every measuring point should be available. (Next steps - data processing –have to be also concerned).

#### End-users feedback and training

- Training of forecasters

The forecaster is the most important element in the forecasting process. A good forecaster needs to possess an excellent knowledge of both hydrology

and the river catchment achieved throough a long-term experience. Therefore the education and training of forecasters (but also the motivation) are crucial.

- Training of end-users There is often a gap between a forecaster and end-user in different way of thinking and different technical language used. We have to ask ourselves if our products are understood and interpreted correctly by our end-users.
- Learn from end-users feedback The feed back of end-users needs and demands must be taken into an account in developing of new tools and in the shape of forecast outputs.

Unfortunately this feedback is often missing.

# 5. The European Flood Alert System (EFAS)

The first international system for forecasting Danube floods and providing an early flood warning was launched on 10<sup>th</sup> March 2008 by the International Commission for the Protection of the Danube River (ICPDR) and the Joint Research Centre (JRC) of the European Commission.

The new system provide the national authorities of countries in the Danube River Basin – the most international river basin in the world - with up to 10 days to prepare for large floods. Examples of national response measures include opening temporary flood retention areas, building temporary flood protection structures such as sandbag walls, and civil protection measures, such as closing down water supply systems (to ovoid contamination) and evacuating community residents.

*Memoranda of Understanding* for the development of the Danube-EFAS have been signed with, Austria, Bulgaria, Czech Republic, Germany, Hungary, Moldova, Serbia, Slovakia, Slovenia, and Romania. EFAS complements but does not replace existing national flood forecasting system. While the Danube-EFAS has already had some testing in the Danube, it will improve through user feedback, so JRC and the ICPDR Flood Protection Expert Group strongly encourage the new system to be used as much as possible.

Danube-EFAS information is available through a password-protected website, 24 hours a day, through an online service managed by the JRC. The system currently includes 700 rainfall stations in the Danube Basin, with plans for an increase to around 3,000 stations through an ongoing European-funded EU-FLOOD-GIS project carried out by JRC. Information includes rainfall and flood forecasts throughout the river basin, and maps showing revers potentially reaching critical alert levels for all Danube tributary revers with upstream areas larger than 4,000 km<sup>2</sup>.

The benefit of EFAS is two-fold. First, EFAS should provide the European Commission with useful information for the preparation and management of aid during a flood crisis. Second, National Water Authorities should benefit from additional medium-range flood information that might contribute to increased preparedness in an upcoming flood event. EFAS is aimed at complementing national flood forecasting systems, not to replace them.

The advantages of EFAS for the European Commission are

- Overview of current flood situation in Europe for European Commission services
- Comparable results across Europe
- Fostering harmonised exchange of hydrological data and information in Europe

The advantages of EFAS for the National hydrological Institutes could be

- Additional information on possible flood situations more than 3 days in advance based on different weather forecasts
- Interpretation of flood ensemble prediction system forecasts based on full sets of EPS
- Increased exchange on flood forecasting issues and EPS research between the different institutes participating in EFAS.

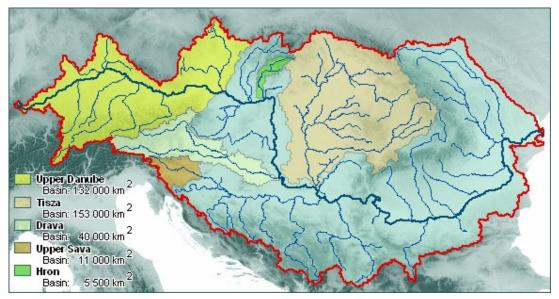


Fig 4: Selected subcatchments of Danube basin for test and evaluation the model

# 6. Navigation

The Danube countries cooperate on navigation under several agreements dating back 1856. The Danube, particularly the middle and lower reaches, has been an important natural waterway for centuries. There are close cooperation between ICPDR and Danubian Commision (centrum in Budapest). In the next table are list of principal watergauge stations which are permanent using for navigation needs.

#### NAVIGATION: Main hydrological water gauge stations at the Danube River

				1961	1990			1971	- 2000	
Name of	Distance	Gauge	Minimal	Responde	Maximal	Responde	Minimal	Responde	Maximal	Responde
water gauge	from	"O" point	operating	discharges	operating	discherges	operating	discharges	operating	discharges
station	the Sulina	above	water stages		water stages		water stages		water stages	
		see level								
	km	М	cm	m3/s .	cm	m3/s	cm	m3/s	cm	m3/s
Germany										
Regensburg - Schwabelweis	2 376,49	324.49 N	292	205	<b>49</b> 7	1350	292	221	472	1332
Pfelling	2 305,50	308.16 N	290	211	643	1370	290	221	659	1378
Hofkirchen	2 256,86	299.60 N	207	324	505	1760	207	335	514	1763
Horkitellen	2 250,00	2)).0011	207	524	505	1700	207	555	514	1705
Austria										
	2 200 70	276.00 4	-						·	
Engelhartszell	2 200,70	276.99 A	216	(00	5.45	2(01		720	<b> </b>	22.42
Linz Kienstock (Stein-Krems)	2 135,17	247.74 A	316	680	545	3691		730	<b> </b>	3342
Klelistock (Stelli-Kfellis)	2 015,21	194.00 A	177 (KWD 1996)	870	625	5002		<u>918</u>	<b> </b>	<u>4621</u>
	1041.5/	154.05 4	· · ·	055	501	5101		07(	<b> </b>	1707
Wien (Korneuburg)	1941.5/	154.05 A	78	855	591	5121		<u>976</u>		<u>4707</u>
Orth	1 929,09	142.20 4	96 (KWD						<b> </b>	
Orth	1 901,83	143,30 A	86 (KWD 1996)							
TT	1 002 02	125.25.4	1990)					075	<b> </b>	4(5)
<u>Hainburg</u>	<u>1 883,92</u>	<u>135.25 A</u>						<u>975</u>		<u>4652</u>
Slovak Republic										
Devín	1 879,80	132.87B	124					1020	· · · · · · · · · · · · · · · · · · ·	1000
Bratislava	1 879,80	132.87B 128.43B	134	1010	682	6552		<u>1030</u>	┢────┤	<u>4899</u>
Sap	1 808,73	128.43B 108.10B	05	1010	002	0552	115	1025	617	4778
<u>Sap</u> Medved'ov most		100.10B					115		01/	
Meaved'ov most Medved'ov	<u>1 806,41</u>	107.42B	85	1037			132	<u>1025</u>	(21	4778
	<u>1 806,40</u>		83	1057				<u>1025</u>	<u>631</u>	4778
Vámosszabadi	<u>1 805,60</u>	<u>108.40B</u>					23	<u>1025</u>	<u>522</u>	4778
Nagybajcs	<u>1 801,00</u>	<u>107.40B</u>					<u>75</u>	<u>1025</u>	<u>532</u>	4778
<u>Kližska Nema</u>	<u>1 792,37</u>	<u>104.65B</u>					<u>168</u>	<u>1025</u>	<u>639</u>	4778
<u>Gönyű</u>	<u>1 790,61</u>	<u>106.04B</u>					<u>-8</u>	<u>1025</u>	<u>463</u>	<u>4778</u>
Zlatná na Ostrove	<u>1 779,10</u>	<u>103.92B</u>					<u>111</u>	<u>1025</u>	<u>575</u>	4778
Komárno ž. most	<u>1 770,40</u>	100.000						<u>1025</u>		<u>4778</u>
<u>Komárom</u>	<u>1 768,30</u>	<u>103.88B</u>					<u>79</u>	<u>1095</u>	<u>513</u>	4695
Komárno nové	<u>1 767,88</u>	<u>103.40B</u>					<u>124</u>	<u>1095</u>	<u>559</u>	<u>4695</u>
Komárno c. most	<u>1 767,80</u>							<u>1095</u>	!	<u>4695</u>
Komárno	1 766,20	103.69B	88	1140						
Hungory										
Hungary	1.806.40	109 4 <b>2</b> D					25	1025		
Medve	1 806,40	108.42 B	26				35	<u>1025</u>		
Medve <i>Vámosszabadi</i>	1 805,60	<u>108.40 B</u>	36		570		22	1025		
Medve <i>Vámosszabadi</i> Nagybajcs	<u>1 805,60</u> 1 801,00	<u>108.40 B</u> 107.62 B	35		570		<u>22</u> 66	<u>1025</u> <u>1025</u>		
Medve <i>Vámosszabadi</i> Nagybajcs Gönyű	<u>1 805,60</u> 1 801,00 1 790,61	<u>108.40 B</u> 107.62 B 106.20 B	35 -38		564		<u>22</u> <u>66</u> <u>-11</u>	<u>1025</u> <u>1025</u> <u>1095</u>		
Medve Vámosszabadi Nagybajcs Gönyű Komárom	<u>1 805,60</u> 1 801,00 1 790,61 1 768,30	<u>108.40 B</u> 107.62 B 106.20 B 103.88 B	35			6412	<u>22</u> <u>66</u> <u>-11</u> <u>79</u>	<u>1025</u> <u>1025</u> <u>1095</u> <u>1095</u>		
Medve Vámosszabadi Nagybajcs Gönyű Komárom Komárno	<u>1 805,60</u> 1 801,00 1 790,61 1 768,30 <u>1 767,88</u>	<u>108.40 B</u> 107.62 B 106.20 B 103.88 B <u>104.12B</u>	35 -38 60		564 590	6412	<u>22</u> <u>66</u> <u>-11</u> <u>79</u> <u>54</u>	<u>1025</u> <u>1025</u> <u>1095</u> <u>1095</u> <u>1095</u>		
Medve Vámosszabadi Nagybajcs Gönyű Komárom Komárno Dunaalmás	1 805,60 1 801,00 1 790,61 1 768,30 1 767,88 1 751,80	<u>108.40 B</u> 107.62 B 106.20 B 103.88 B <u>104.12B</u> 103.12 B	35 -38		564	6412	22 66 -11 79 54 97	<u>1025</u> <u>1025</u> <u>1095</u> <u>1095</u> <u>1095</u> <u>1170</u>		
Medve Vámosszabadi Nagybajcs Gönyű Komárom Komárno Dunaalmás Radvány	I 805,60           1 801,00           1 790,61           1 768,30           I 767,88           1 751,80           I748,25	<u>108.40 B</u> 107.62 B 106.20 B 103.88 B <u>104.12B</u> 103.12 B <u>102.88B</u>	35 -38 60		564 590	6412	22 66 -11 79 54 97 106	<u>1025</u> <u>1025</u> <u>1095</u> <u>1095</u> <u>1095</u> <u>1170</u> <u>1170</u>		
Medve Vámosszabadi Nagybajcs Gönyű Komárno Lounaalmás Radvány Dunaalmás	1 805,60           1 801,00           1 790,61           1 768,30           1 767,88           1 751,80           1748,25           1745,10	108.40 B 107.62 B 106.20 B 103.88 B 104.12B 103.12 B 102.88B 102.64B	35 -38 60 67		564 590 546	6412	22 66 -11 79 54 97 106 99	<u>1025</u> <u>1025</u> <u>1095</u> <u>1095</u> <u>1095</u> <u>1170</u> <u>1170</u> <u>1170</u>		
Medve Vámosszabadi Nagybajcs Gönyü Komárom Komárno Dunaalmás Radvány Dunamocs Esztergom	<i>I 805,60</i> 1 801,00 1 790,61 1 768,30 <i>I 767,88</i> 1 751,80 <i>I748,25</i> <i>I745,10</i> 1 718,52	<u>108.40 B</u> 107.62 B 106.20 B 103.88 B <u>104.12B</u> 103.12 B <u>102.88B</u> <u>102.64B</u> 100.92 B	35 -38 60 67 		564 590 546 536	6412	22 66 -11 79 54 97 106 99 60	1025 1025 1095 1095 1095 1170 1170 1170 1170		
Medve Vámosszabadi Nagybajcs Gönyű Komárom Momárom Dunaalmás Radvány Dunamocs Esztergom Szob	I 805,60           1 801,00           1 790,61           1 768,30           I 767,88           1 751,80           I748,25           I745,10           1 718,52           1 706,60	<u>108.40 B</u> 107.62 B 106.20 B 103.88 B <u>104.12B</u> 103.12 B <u>102.88B</u> <u>102.64B</u> 100.92 B 99.85 B	35 -38 60 67 38 69		564 590 546 536 549		22 66 -11 79 54 97 106 99 60 80	1025 1025 1095 1095 1095 1170 1170 1170 1170 1170		
Medve Vámosszabadi Nagybajcs Gönyű Komárom Komárno Dunaalmás Radvány Dunamocs Esztergom Szob Nagymaros	1805,60 1801,00 1790,61 1768,30 1767,88 1751,80 1748,25 1745,10 1718,52 1706,60 1694,60	<u>108.40 B</u> 107.62 B 106.20 B 103.88 B <u>104.12B</u> 103.12 B <u>102.88B</u> <u>102.64B</u> 100.92 B 99.85 B 99.38 B	35 -38 60 67 -38 67 -38 69 -10	1040	564 590 546 536 536 549 510	6412	22 66 -11 79 54 97 106 99 60 80 -10	1025 1025 1095 1095 1095 1170 1170 1170 1170 1180 1180		
Medve Vámosszabadi Nagybajcs Gönyű Komárno Dunaalmás Radvány Dunamocs Esztergom Szob Nagymaros Vác	I 805,60           1 801,00           1 790,61           1 768,30           I 767,88           1 751,80           I748,25           I745,10           1 718,52           1 706,60	108.40 B 107.62 B 106.20 B 103.88 B 104.12B 103.12 B 102.88B 102.64B 100.92 B 99.85 B 99.38 B 98.12 B	35 -38 60 67 38 69		564 590 546 536 549		22 66 -11 79 54 97 106 99 60 80	1025 1025 1095 1095 1095 1170 1170 1170 1170 1170		
Medve Vámosszabadi Nagybajcs Gönyű Komárom Komárno Dunaalmás Radvány Dunamocs Esztergom Szob Nagymaros	1805,60 1801,00 1790,61 1768,30 1767,88 1751,80 1748,25 1745,10 1718,52 1706,60 1694,60	<u>108.40 B</u> 107.62 B 106.20 B 103.88 B <u>104.12B</u> 103.12 B <u>102.88B</u> <u>102.64B</u> 100.92 B 99.85 B 99.38 B	35 -38 60 67 -38 67 -38 69 -10		564 590 546 536 536 549 510		22 66 -11 79 54 97 106 99 60 80 -10	1025 1025 1095 1095 1095 1170 1170 1170 1170 1180 1180		
Medve Vámosszabadi Nagybajcs Gönyű Komárno Dunaalmás Radvány Dunamocs Esztergom Szob Nagymaros Vác	I 805,60           1 801,00           1 790,61           1 768,30           I 767,88           1 751,80           I 748,25           I 745,10           1 718,52           1 706,60           1 694,60           1 679,50           I 671,60           I 670,50	108.40 B 107.62 B 106.20 B 103.88 B 104.12B 103.12 B 102.88B 102.64B 100.92 B 99.85 B 99.85 B 99.38 B 99.38 B 99.38 B 97.51B	35 -38 60 67 -38 67 -38 69 -10		564 590 546 536 536 549 510		22 66 -11 79 54 97 106 99 90 60 80 -10	<u>1025</u> <u>1025</u> <u>1095</u> <u>1095</u> <u>1170</u> <u>1170</u> <u>1170</u> <u>1170</u> <u>1180</u> <u>1180</u> <u>903</u>		
Medve Vámosszabadi Nagybajcs Gönyű Komárom Komárno Dunaalmás Radvány Dunamocs Esztergom Szob Nagymaros Vác Felsőgöd	<i>1 805,60</i> 1 801,00 1 790,61 1 768,30 <i>1 767,88</i> 1 751,80 <i>1748,25</i> <i>1748,25</i> <i>1745,10</i> <i>1 718,52</i> 1 706,60 1 694,60 1 679,50 <i>1671,60</i>	108.40 B 107.62 B 106.20 B 103.88 B 103.12 B 103.12 B 102.64B 100.92 B 99.85 B 99.38 B 99.38 B 99.38 B	35 -38 60 67 -38 67 -38 69 -10		564 590 546 536 536 549 510		22 66 -11 79 54 97 106 99 99 99 60 60 -10 11	1025 1025 1095 1095 1095 1170 1170 1170 1170 1170 1180 903 903		
Medve Vámosszabadi Nagybajcs Gönyű Komárno Dunaalmás Radvány Dunamocs Esztergom Szob Nagymaros Vác Felsőgöd Surány	I 805,60           1 801,00           1 790,61           1 768,30           I 767,88           1 751,80           I 748,25           I 745,10           1 718,52           1 706,60           1 694,60           1 679,50           I 671,60           I 670,50	108.40 B 107.62 B 106.20 B 103.88 B 104.12B 103.12 B 102.88B 102.64B 100.92 B 99.85 B 99.85 B 99.38 B 99.38 B 99.38 B 97.51B	35 -38 60 67 -38 67 -38 69 -10		564 590 546 536 536 549 510		22 66 -11 79 54 97 106 80 -10 -10 11 25 12	1025 1095 1095 1095 1170 1170 1170 1170 1170 1180 903 903 903		
Medve Vámosszabadi Nagybajcs Gönyű Komárno Dunaalmás Radvány Dunamocs Esztergom Szob Nagymaros Vác Felsőgöd Surány Obuda	<i>1 805,60</i> 1 801,00 1 790,61 1 768,30 <i>1 767,88</i> 1 751,80 <i>1748,25</i> <i>1745,10</i> 1 718,52 1 706,60 1 679,50 <i>1679,50</i> <i>1679,50</i> <i>1 654,50</i>	108.40 B 107.62 B 106.20 B 106.20 B 103.88 B 103.12 B 102.88B 102.64B 100.92 B 99.85 B 99.85 B 99.38 B 99.38 B 99.38 B 97.51B 95.38 B	35 -38 60 67 	1040	564 590 546 536 549 510 557	6344	22 66 -11 79 97 106 99 60 80 -10 11 25 12 122	1025 1095 1095 1095 1170 1170 1170 1170 1170 1180 1180 903 903 903 1180		
Medve Vámosszabadi Nagybajcs Gönyü Komárno Dunaalmás Radvány Dunamocs Esztergom Szob Nagymaros Vác Felsőgöd Surány Obuda Budapest (Vigadó tér)	<i>1 805,60</i> 1 801,00 1 790,61 1 768,30 <i>1 767,88</i> 1 751,80 <i>1748,25</i> <i>1745,10</i> 1 718,52 1 706,60 1 694,60 1 679,50 <i>1671,60</i> <i>1651,50</i> 1 646,50	108.40 B 107.62 B 106.20 B 103.88 B 103.88 B 103.12 B 103.12 B 102.64B 100.92 B 99.85 B 99.38 B 99.38 B 99.38 B 99.38 B 97.48B 95.38 B	35 -38 60 67 	1040	564 590 546 536 549 510 557	6344	22 66 -11 79 54 97 106 99 99 60 60 -10 11 11 25 12 12 122 92	1025 1025 1095 1095 1170 1170 1170 1170 1170 1180 903 903 903 1180 1180		
Medve Vámosszabadi Nagybajcs Gönyü Komárom Komárno Dunaalmás Radvány Dunaalmás Szob Nagymaros Vác Felsőgöd Surány Obuda Budapest (Vigadó tér) Kvassav zsilip	1805,60 1801,00 1790,61 1768,30 1767,88 1751,80 1748,25 174	108.40 B 107.62 B 106.20 B 103.88 B 103.12 B 102.88B 102.64B 100.92 B 99.85 B 99.38 B 99.38 B 99.38 B 97.48B 97.51B 95.38 B 94.98 B	35 -38 60 67 	1040	564 590 546 536 549 510 557	6344	22 66 -11 79 54 97 106 99 60 80 -10 11 11 25 12 12 122 92 87	<u>1025</u> <u>1095</u> <u>1095</u> <u>1170</u> <u>1170</u> <u>1170</u> <u>1170</u> <u>1180</u> <u>903</u> <u>903</u> <u>903</u> <u>1180</u> <u>1180</u>		
Medve Vámosszabadi Nagybajcs Gönyű Komárno Dunaalmás Radvány Dunaamocs Esztergom Szob Nagymaros Vác Felsőgöd Surány Obuda Budapest (Vigadó tér) Kvassav zsilip Budapest	<i>1 805,60</i> 1 801,00 1 790,61 1 768,30 <i>1 767,88</i> 1 751,80 <i>1748,25</i> <i>1748,25</i> <i>1748,25</i> <i>1748,25</i> <i>1748,25</i> <i>1748,25</i> <i>1748,25</i> <i>1748,25</i> <i>1748,25</i> <i>1748,25</i> <i>1748,25</i> <i>1748,25</i> <i>1748,25</i> <i>1748,25</i> <i>1748,25</i> <i>1748,25</i> <i>1748,25</i> <i>1748,25</i> <i>1748,25</i> <i>1748,25</i> <i>1748,25</i> <i>1748,25</i> <i>1748,25</i> <i>1748,25</i> <i>1748,25</i> <i>1748,25</i> <i>1748,25</i> <i>1748,25</i> <i>1748,25</i> <i>1748,25</i> <i>1748,25</i> <i>1748,25</i> <i>1748,25</i> <i>1748,25</i> <i>1748,25</i> <i>1748,25</i> <i>1748,25</i> <i>1748,25</i> <i>1748,25</i> <i>1748,25</i> <i>1748,25</i> <i>1748,25</i> <i>1748,25</i> <i>1748,25</i> <i>1748,25</i> <i>1748,25</i> <i>1748,25</i> <i>1748,25</i> <i>1748,25</i> <i>1748,25</i> <i>1748,25</i> <i>1748,25</i> <i>1748,25</i> <i>1748,25</i> <i>1748,25</i> <i>1748,25</i> <i>1748,25</i> <i>1748,25</i> <i>1748,25</i> <i>1748,25</i> <i>1748,25</i> <i>1748,25</i> <i>1748,25</i> <i>1748,25</i> <i>1748,25</i> <i>1748,25</i> <i>1748,25</i> <i>1748,25</i> <i>1748,25</i> <i>1748,25</i> <i>1671,60</i> <i>1654,50</i> <i>1642,17</i> <i>1636,93</i> <i>1636,93</i>	108.40 B 107.62 B 106.20 B 103.88 B 103.88 B 103.12 B 102.88B 102.64B 100.92 B 99.85 B 99.38 B 99.38 B 97.48B 97.51B 95.38 B 94.98 B 94.82B	35 -38 60 67 -38 69 -10 -5 -5 -5 -5 -80	1040	564 590 546 536 549 510 557 668	6344	22 66 -11 79 54 97 106 99 60 80 -10 11 25 12 122 92 87 87 42	<u>1025</u> <u>1095</u> <u>1095</u> <u>1170</u> <u>1170</u> <u>1170</u> <u>1170</u> <u>1180</u> <u>903</u> <u>903</u> <u>903</u> <u>903</u> <u>1180</u> <u>1180</u> <u>1180</u>		
Medve Vámosszabadi Nagybajcs Gönyű Komárno Dunaalmás Radvány Dunaalmás Radvány Dunamocs Esztergom Szob Nagymaros Vác Felsőgöd Surány Obuda Budapest (Vigadó tér) Kvassav zsilip Budafok Ercsi Adony	I 805,60           1 801,00           1 790,61           1 768,30           I 767,88           1 751,80           I 748,25           I 748,25           I 745,10           1 718,52           1 706,60           1 694,60           1 679,50           I 674,60           I 674,60           I 674,60           I 674,60           I 674,60           I 674,60           I 664,50           I 646,50           I 646,50           I 646,50           I 636,93           I 613,20	108.40 B 107.62 B 106.20 B 103.88 B 104.12B 103.12 B 102.88B 102.64B 100.92 B 99.85 B 99.38 B 99.38 B 99.38 B 97.48B 97.51B 94.98 B 94.98 B 94.30B	35 -38 60 67 -38 69 -10 -5 -5 -5 -5 -28	1040	564 590 546 536 549 510 557 668 668	6344	22 66 -11 79 54 97 106 80 -10 11 25 12 12 292 87 42 18 11	1025           1095           1095           1095           1095           1170           1170           1170           1170           1180           903           903           1180           1180           1180           1180           1180           1180           1180           1180           1180           1180           1180           1180           1180           1180		
Medve Vámosszabadi Nagybajcs Gönyű Komárno Lounaalmás Radvány Dunaalmás Radvány Dunamocs Esztergom Szob Nagymaros Vác Felsőgöd Surány Obuda Budapest (Vigadó tér) Kvasay zsilip Budafok Ercsi Adony Dunaújváros	I 805,60           1 801,00           1 790,61           1 768,30           I 767,88           1 751,80           I 748,25           I 745,10           1 718,52           1 706,60           1 694,60           1 679,50           1 671,60           1 654,50           1 646,50           1 6462,17           1 636,93           1 613,20           1 597,70	108.40 B           107.62 B           106.20 B           106.20 B           103.88 B           104.12B           103.12 B           103.12 B           102.88B           102.64B           100.92 B           99.85 B           99.85 B           98.12 B           97.51B           95.38 B           94.98 B           94.98 B           94.82B           92.73 B           91.68 B           90.28 B	35 -38 60 67 -38 69 -10 -5 -5 -5 -5 -28 80 -28 1	1040	564 590 546 536 549 510 557 668 668 556 539	6344	22 66 -11 79 54 97 106 80 -10 60 80 -10 11 25 12 122 122 87 12 122 87 12 122 122 122 122 122 122 122 122 122	1025           1095           1095           1095           1095           1170           1170           1170           1170           1170           1170           1170           1180           903           903           1180           1180           1180           1180           1180           1180           1180           1180           1180           1180           1180           1180           1180		
Medve Vámosszabadi Nagybajcs Gönyű Komárno Komárno Dunaalmás Radvány Dunamocs Esztergom Szob Nagymaros Vác Felsőgöd Surány Obuda Budapest (Vigadó tér) Kvassav zsilip Budafok Ercsi Adony Dunaújváros Dunaföldvár	I 805,60           1 801,00           1 790,61           1 768,30           I 767,88           1 751,80           I 748,25           I 745,10           1 718,52           1 706,60           1 679,50           I 671,60           I 654,50           I 646,50           I 646,50           I 63,20           I 597,70           I 580,60           I 560,60	108.40 B 107.62 B 106.20 B 103.88 B 103.12 B 103.12 B 103.12 B 102.64B 100.92 B 99.85 B 99.28 B 90.28 B 88.86 B	35 -38 60 67 -38 69 -10 -5 -5 -5 -5 -28 80 -28 80 -28 -58	1040	564 590 546 536 549 510 557 668 668 556 539 551	6344	22 66 -11 79 54 97 106 80 -10 11 25 12 12 292 87 42 18 11	1025           1095           1095           1095           1170           1170           1170           1170           1170           1170           1170           1180           1180           1180           1180           1180           1180           1180           1180           1180           1180           1180           1180           1180           1180           1180           1180           1180           1180           1180		
Medve Vámosszabadi Nagybajcs Gönyű Komárno Lonaalmás Radvány Dunaalmás Radvány Dunamocs Esztergom Szob Nagymaros Vác Felsőgöd Surány Obuda Budapest (Vigadó tér) Kvassav zsilip Budafok Ercsi Adony Dunaújváros Dunaíjváros Dunaföldvár Paks	I 805,60           1 801,00           1 790,61           1 768,30           I 767,88           1 751,80           I 748,25           I 745,10           1 718,52           1 706,60           1 694,60           1 679,50           1 646,50           1 646,50           1 597,70           1 580,60           1 531,30	108.40 B 107.62 B 106.20 B 103.88 B 103.88 B 103.12 B 102.64B 100.92 B 99.85 B 99.85 B 99.38 B 99.38 B 99.38 B 99.38 B 97.48B 92.73 B 94.92 B 94.92 B 94.92 B 94.92 B 94.92 B 94.92 B 94.93 B 95.33 B 94.93 B 95.33 B 94.93 B 95.33 B 94.93 B 95.33 B 94.93 B 95.33 B 94.93 B 94.93 B 95.33 B 94.93 B 95.33 B 94.93 B 94.93 B 95.33 B 94.93 B 94.93 B 94.93 B 94.93 B 94.93 B 94.93 B 95.33 B 94.93 B 94.93 B 95.33 B 94.93 B 94.93 B 95.33 B 95.35	35 -38 60 	1040	564 590 546 546 549 510 557 668 668 556 539 551 546 720	6344	22 66 -11 79 97 106 99 99 60 -10 -10 11 25 12 12 12 12 12 12 12 12 12 12 12 12 12	1025           1095           1095           1095           1170           1170           1170           1170           1170           1170           1170           1170           1180           903           903           1180           1180           1180           1180           1180           1180           1180           1180           1180           1180           1180           1180           1180		
Medve Vámosszabadi Nagybajcs Gönyü Komárno Dunaalmás Radvány Dunamocs Esztergom Szob Nagymaros Vác Felsőgöd Surány Obuda Budapest (Vigadó tér) Kvassay zsilip Budafok Ercsi Adony Dunaťjváros Dunaťjváros Dunaťjołdrár Paks Dombori	I 805,60           1 801,00           1 790,61           1 768,30           I 767,88           1 751,80           I 745,10           1 718,52           1 745,10           1 718,52           1 706,60           1 694,60           1 679,50           1 654,50           1 646,50           1 646,50           1 597,70           1 580,60           1 531,30           1 506,70	108.40 B 107.62 B 106.20 B 103.88 B 103.12 B 102.88B 102.88B 102.64B 100.92 B 99.85 B 99.38 B 99.38 B 99.38 B 97.51B 97.51B 94.98 B 94.98 B 94.98 B 94.82B 94.30B 92.73 B 91.68 B 90.28 B 90.28 B 90.28 B 88.86 B 85.38 B 83.58 B	35 -38 60 67 -38 69 -10 -5 -5 -5 -5 -5 -5 -28 -28 -28 -28 -58 -6 -6 -4	1040	564 590 546 549 510 557 668 557 668 559 551 546 720 755	6344	22 66 -11 79 54 97 106 99 99 60 80 -10 11 12 12 122 122 122 122 122 122 122	1025           1025           1095           1095           1170           1170           1170           1170           1170           1170           1170           1170           1180           1180           1180           1180           1180           1180           1180           1180           1180           1180           1180           1180           1180           1180           1180           1180           1180           1180		
Medve Vámosszabadi Nagybajcs Gönyű Komárno Lonaalmás Radvány Dunaalmás Radvány Dunamocs Esztergom Szob Nagymaros Vác Felsőgöd Surány Obuda Budapest (Vigadó tér) Kvassav zsilip Budafok Ercsi Adony Dunaújváros Dunaíjváros Dunaföldvár Paks	I 805,60           1 801,00           1 790,61           1 768,30           I 767,88           1 751,80           I 748,25           I 745,10           1 718,52           1 706,60           1 694,60           1 679,50           1 646,50           1 646,50           1 597,70           1 580,60           1 531,30	108.40 B 107.62 B 106.20 B 103.88 B 103.88 B 103.12 B 102.64B 100.92 B 99.85 B 99.85 B 99.38 B 99.38 B 99.38 B 99.38 B 97.48B 92.73 B 94.92 B 94.92 B 94.92 B 94.92 B 94.92 B 94.92 B 94.93 B 95.33 B 94.93 B 95.33 B 94.93 B 95.33 B 94.93 B 95.33 B 94.93 B 95.33 B 94.93 B 94.93 B 95.33 B 94.93 B 95.33 B 94.93 B 94.93 B 95.33 B 94.93 B 94.93 B 94.93 B 94.93 B 94.93 B 94.93 B 95.33 B 94.93 B 94.93 B 95.33 B 94.93 B 94.93 B 95.33 B 95.35	35 -38 60 67 -38 69 -10 -5 -5 -5 -5 -5 -5 -28 80 -28 -58 -58 -58 -6	1040	564 590 546 546 549 510 557 668 668 556 539 551 546 720	6344	22 66 -11 79 97 106 99 99 60 -10 -10 11 25 12 12 12 12 12 12 12 12 12 12 12 12 12	1025           1095           1095           1095           1170           1170           1170           1170           1170           1170           1170           1170           1180           903           903           1180           1180           1180           1180           1180           1180           1180           1180           1180           1180           1180           1180           1180		

Croatia										
Vukovar	1 336,50	76.188 A	73							
llok	1 301,50	73.96 A								
~										
Serbia										
Bezdan	1 425,50	80.64 A	30	1150	596	5305	<u>10</u>	<u>1140</u>	<u>576</u>	<u>5048</u>
Bogojevo	1 367,40	77.46 A	80	1530	635	6106	<u>84</u>	<u>1480</u>	<u>593</u>	<u>5720</u>
Novi Sad	1 255,10	71.73 A	80							
Zemun	1 173,00	67.87 A								
Smederevo	1 116,30	65.36 A								
Bulgaria										
Novo Selo		27.00 MN	120	2710	784	12542				
Lom		22.89 MN	174	2826	795	13201				
Oriahovo		21.56 MN	46	2630	658	11633				
Svistov		15.10 MN	88	2848	782	13990				
Roussé		11.99 MN	107	2865	783	14751				
Silistra	375,50	6.50 MN	77	2928	717	12980				
Rumania										
Kumama										
Calafat	795.00 2	6 683 MN	60				57	-	671	
<u>Calafat</u>		6.683 MN	60				57	2008	<u>671</u>	11020
<u>Corabia</u>	630,00 2	0.123 MN	60 23				44	<u>2908</u>	632	<u>11839</u>
<u>Corabia</u> Giurgiu	630,00 2 493,00	0.123 MN 13.06 MN	23		714	12502	<u>44</u> <u>6</u>	3085	<u>632</u> <u>637</u>	12015
<u>Corabia</u> <u>Giurgiu</u> Oltenița	630,00 2 493,00 430,00	0.123 MN 13.06 MN 10.01MN			714	13593	<u>44</u> <u>6</u> <u>48</u>	<u>3085</u> <u>3104</u>	<u>632</u> <u>637</u> <u>631</u>	<u>12015</u> 12026
<u>Corabia</u> <u>Giurgiu</u> Oltenița Călărași	630,00 2 493,00 430,00 370,00	0.123 MN 13.06 MN 10.01MN 7.306MN	23 44				<u>44</u> <u>6</u> <u>48</u> <u>1</u>	<u>3085</u> 3104 3143	<u>632</u> <u>637</u> <u>631</u> <u>585</u>	<u>12015</u> <u>12026</u> <u>12151</u>
<u>Corabia</u> <u>Giurgiu</u> Oltenița Călărași Cernavoda	630,00 2 493,00 430,00 370,00 300,00	0.123 MN 13.06 MN 10.01MN 7.306MN 4.866 MN	23 44 -39		714 604	13593 6266	<u>44</u> <u>6</u> <u>48</u> <u>1</u> <u>-42</u>	<u>3085</u> <u>3104</u>	<u>632</u> <u>637</u> <u>631</u> <u>585</u> <u>595</u>	<u>12015</u> 12026
Corabia Giurgiu Oltenița Călărași Cernavoda Hârsova	630,00 2 493,00 430,00 370,00 300,00 252,00	0.123 MN 13.06 MN 10.01MN 7.306MN 4.866 MN 3.08 MN	23 44				<u>44</u> <u>6</u> <u>48</u> <u>1</u> <u>-42</u> <u>35</u>	<u>3085</u> <u>3104</u> <u>3143</u> <u>990</u>	632 637 631 585 595 633	<u>12015</u> <u>12026</u> <u>12151</u> <u>7822</u>
Corabia Giurgiu Oltenița Călărași Cărnavoda Hârsova Brăila	630,00 2 493,00 430,00 370,00 300,00 252,00 170,00	0.123 MN 13.06 MN 10.01MN 7.306MN 4.866 MN 3.08 MN 1.08 MN	23 44 -39 19				<u>44</u> <u>6</u> <u>48</u> <u>1</u> <u>-42</u> <u>35</u> <u>101</u>	<u>3085</u> 3104 3143	632 637 631 585 595 633 601	<u>12015</u> <u>12026</u> <u>12151</u>
<u>Corabia</u> <u>Giurgiu</u> Olteniţa <u>Călăraşi</u> <u>Cernavoda</u> <u>Hârsova</u> Bräila <u>Galați</u>	630,00 2 493,00 370,00 300,00 252,00 170,00 150,00	0.123 MN 13.06 MN 10.01MN 7.306MN 4.866 MN 3.08 MN 1.08 MN 0.861MN	23 44 -39 19 52				<u>44</u> <u>6</u> <u>48</u> <u>1</u> <u>-42</u> <u>35</u> <u>101</u> <u>102</u>	<u>3085</u> <u>3104</u> <u>3143</u> <u>990</u>	632 637 631 585 595 633 601 569	<u>12015</u> <u>12026</u> <u>12151</u> <u>7822</u>
<u>Corabia</u> <u>Giurgiu</u> <u>Olteniţa</u> <u>Călărași</u> <u>Cernavoda</u> <u>Hârsova</u> Brâila Galați Isaccea	630,00 2 493,00 370,00 300,00 252,00 170,00 150,00 103,80	0.123 MN 13.06 MN 10.01MN 7.306MN 4.866 MN 3.08 MN 1.08 MN 0.861MN 0.688 MN	23 44 -39 19 52 42		604	6266	44           6           48           1           -42           35           101           102           77	<u>3085</u> <u>3104</u> <u>3143</u> <u>990</u> <u>3243</u>	632 637 631 585 595 633 601 569 462	<u>12015</u> <u>12026</u> <u>12151</u> <u>7822</u> <u>12213</u>
<u>Corabia</u> <u>Giurgiu</u> Olteniţa <u>Călăraşi</u> <u>Cernavoda</u> <u>Hârsova</u> Bräila <u>Galați</u>	630,00 2 493,00 370,00 300,00 252,00 170,00 150,00 103,80	0.123 MN 13.06 MN 10.01MN 7.306MN 4.866 MN 3.08 MN 1.08 MN 0.861MN	23 44 -39 19 52				<u>44</u> <u>6</u> <u>48</u> <u>1</u> <u>-42</u> <u>35</u> <u>101</u> <u>102</u>	<u>3085</u> <u>3104</u> <u>3143</u> <u>990</u>	632 637 631 585 595 633 601 569	<u>12015</u> <u>12026</u> <u>12151</u> <u>7822</u> <u>12213</u>
<u>Corabia</u> <u>Giurgiu</u> <u>Olteniţa</u> <u>Călărași</u> <u>Cernavoda</u> <u>Hârsova</u> Brâila Galați Isaccea	630,00 2 493,00 370,00 300,00 252,00 170,00 150,00 103,80	0.123 MN 13.06 MN 10.01MN 7.306MN 4.866 MN 3.08 MN 1.08 MN 0.861MN 0.688 MN	23 44 -39 19 52 42		604	6266	44           6           48           1           -42           35           101           102           77	<u>3085</u> <u>3104</u> <u>3143</u> <u>990</u> <u>3243</u>	632 637 631 585 595 633 601 569 462	<u>12015</u> <u>12026</u> <u>12151</u> <u>7822</u> <u>12213</u>
<u>Corabia</u> <u>Giurgiu</u> <u>Olteniţa</u> <u>Câlărași</u> <u>Cernavoda</u> <u>Hârsova</u> <u>Brăila</u> <u>Brăila</u> <u>Galați</u> <u>Isaccea</u> <u>Tulcea</u> Moldavia	630,00 2 493,00 370,00 300,00 252,00 170,00 150,00 103,80	0.123 MN 13.06 MN 10.01MN 7.306MN 4.866 MN 3.08 MN 1.08 MN 0.861MN 0.688 MN	23 44 -39 19 52 42		604	6266	44           6           48           1           -42           35           101           102           77	<u>3085</u> <u>3104</u> <u>3143</u> <u>990</u> <u>3243</u>	632 637 631 585 595 633 601 569 462	<u>12015</u> <u>12026</u> <u>12151</u> <u>7822</u> <u>12213</u>
Corabia Giurgiu Oltenița Călărași Cernavoda Hârsova Brăila Galați Isaccea Tulcea	630,00 2 493,00 370,00 300,00 252,00 170,00 150,00 103,80 72,00	0.123 MN 13.06 MN 10.01MN 7.306MN 4.866 MN 3.08 MN 1.08 MN 0.861MN 0.688 MN 0.559 MN	23 44 -39 19 52 42		604	6266	44           6           48           1           -42           35           101           102           77	<u>3085</u> <u>3104</u> <u>3143</u> <u>990</u> <u>3243</u>	632 637 631 585 595 633 601 569 462	<u>12015</u> <u>12026</u> <u>12151</u> <u>7822</u> <u>12213</u> <u>11248</u>
<u>Corabia</u> <u>Giurgiu</u> <u>Olteniţa</u> <u>Câlărași</u> <u>Cernavoda</u> <u>Hârsova</u> <u>Brăila</u> <u>Brăila</u> <u>Galați</u> <u>Isaccea</u> <u>Tulcea</u> Moldavia	630,00 2 493,00 370,00 300,00 252,00 170,00 150,00 103,80 72,00	0.123 MN 13.06 MN 10.01MN 7.306MN 4.866 MN 3.08 MN 1.08 MN 0.861MN 0.688 MN	23 44 -39 19 52 42	3180	604	6266	44           6           48           1           -42           35           101           102           77	<u>3085</u> <u>3104</u> <u>3143</u> <u>990</u> <u>3243</u>	632 637 631 585 595 633 601 569 462	<u>12015</u> <u>12026</u> <u>12151</u> <u>7822</u> <u>12213</u> <u>11248</u>
<u>Corabia</u> <u>Giurgiu</u> <u>Olteniţa</u> <u>Cătăraşi</u> <u>Cernavoda</u> <u>Hârsova</u> Brâila Galaţi Isaccea Tulcea Moldavia Ukraine	630,00 2 493,00 370,00 300,00 252,00 170,00 150,00 103,80 72,00	0.123 MN 13.06 MN 10.01MN 7.306MN 4.866 MN 3.08 MN 1.08 MN 0.861MN 0.688 MN 0.559 MN	23 44 -39 19 52 42 50	3180	604	6266	44 6 48 1 -42 35 101 102 77 64	<u>3085</u> <u>3104</u> <u>3143</u> <u>990</u> <u>3243</u> <u>1721</u>	632 637 631 585 595 633 601 569 462 389	<u>12015</u> <u>12026</u> <u>12151</u> <u>7822</u> <u>12213</u>

Values expressed in altitude system

- A Adriatic altitude systém
- B Batic altitude sys-tém
- N North altitude system

MN - Mediterrian altitude system

#### **References**:

National reports *Assessment of Flood monitoring and Forecasting* of the Danube River Countries. (2006, 2007, 2008, 2009)

IHP of the Danube countries: Project 10 *Common hydrological metadatabase of the countries sharing the Danube Catchment*"

Stančík A., Jovanovič S. and all.H: Hydrology of the river Danube. 1988

Hydrologischers Nachschlagewerk Der Donau 1921 -2001, Donaukommission, Budapest 2006